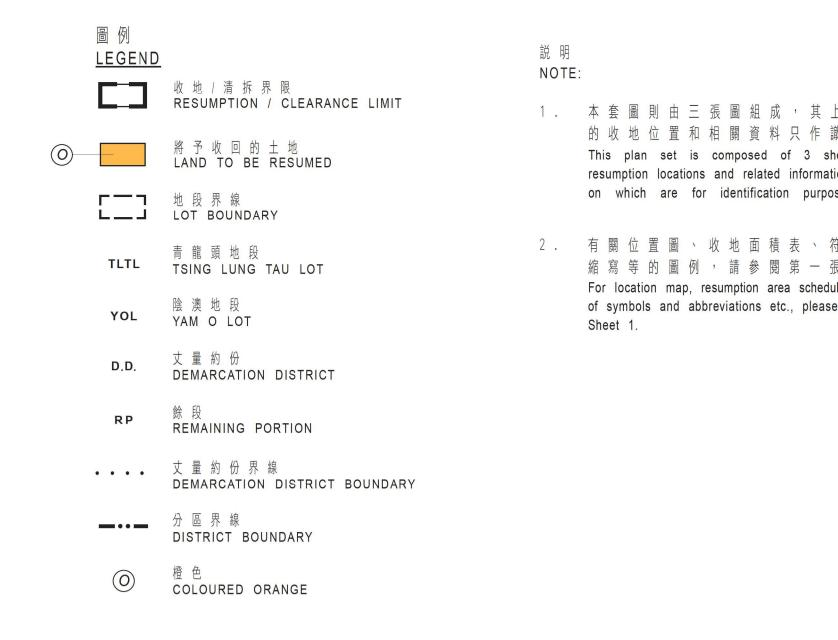


<u> II</u>



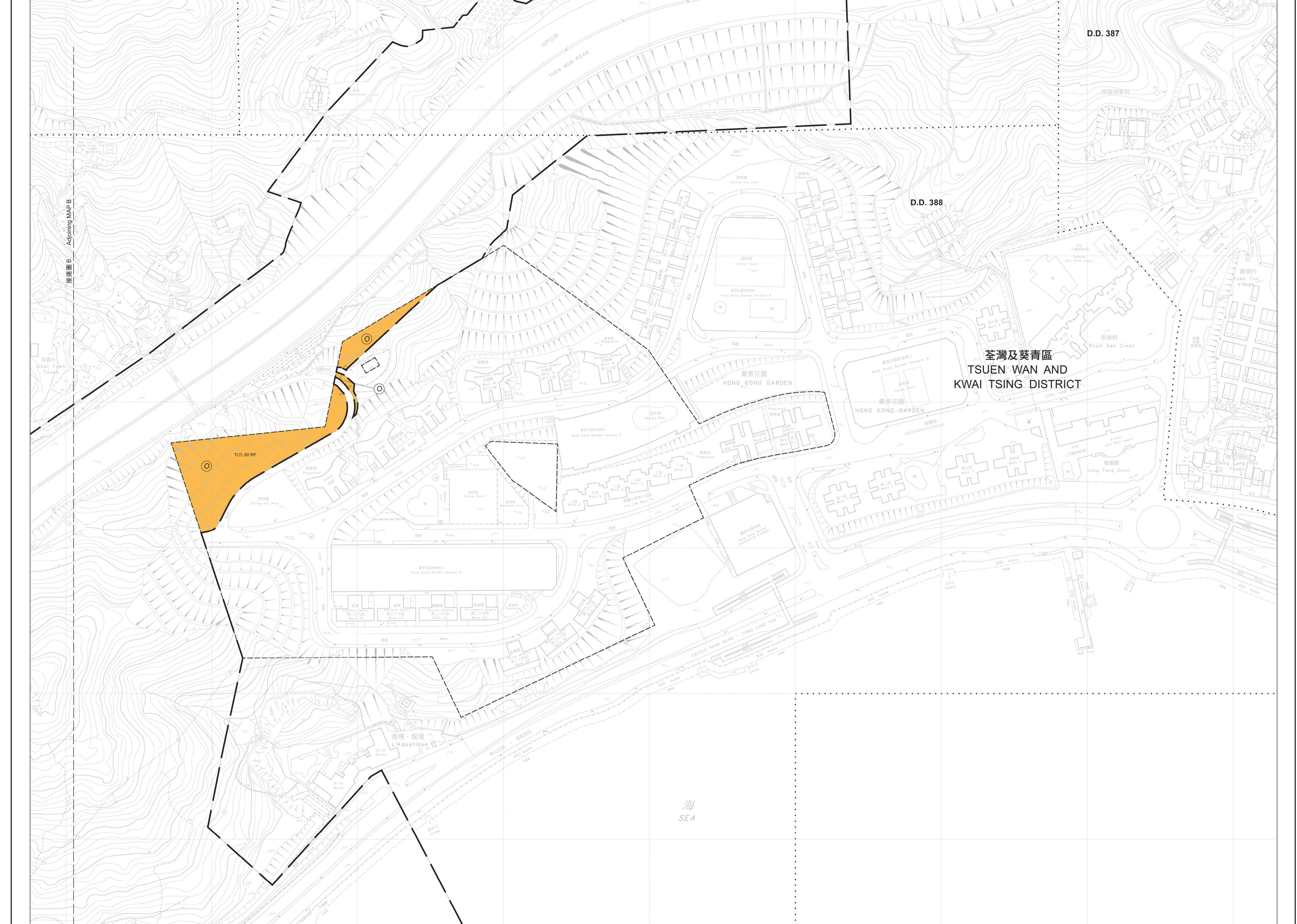


上標示	Area o
識別用。	世
sheets, the	
ation shown	
poses only.	丈量約份第388約地段第3 LOT 97 in D.D. 388
符號和	青龍頭地段第60號餘段 TLTL 60 RP
張 。 dule, legend	總面積 T
ise refer to	

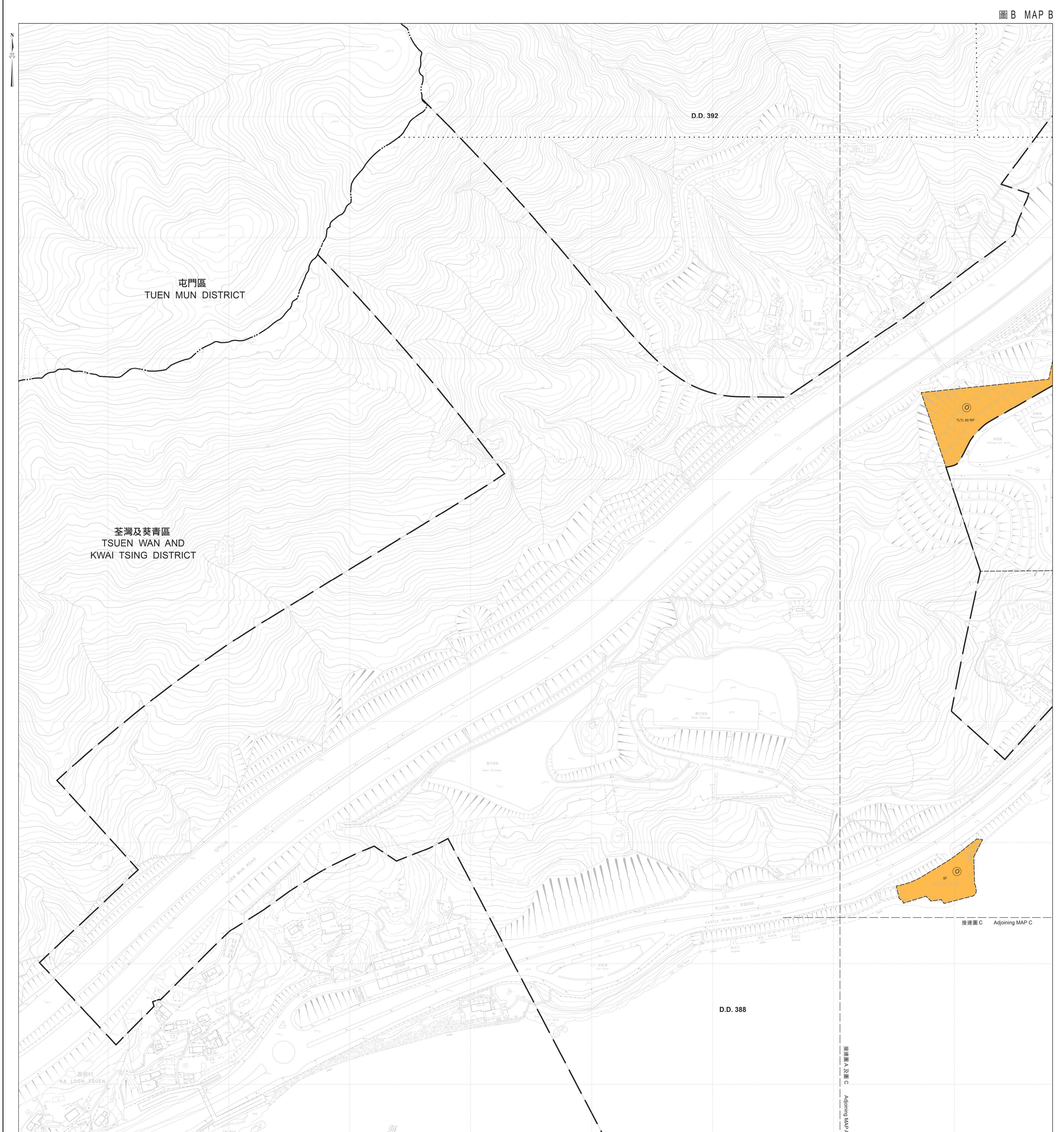
將予收回土地的面積 Area of Land to be Resumed				
地段編號 Lot No.	平方米(約數) m ² (about)	平方呎(約數) ft ² (about)		
丈量約份第388約地段第97號 LOT 97 in D.D. 388	1777.6	19134		
青龍頭地段第60號餘段 (部分) TLTL 60 RP (Portion)	4455.4	47958		
總面積 TOTAL AREA	6233.0	67092		

D.D. 392

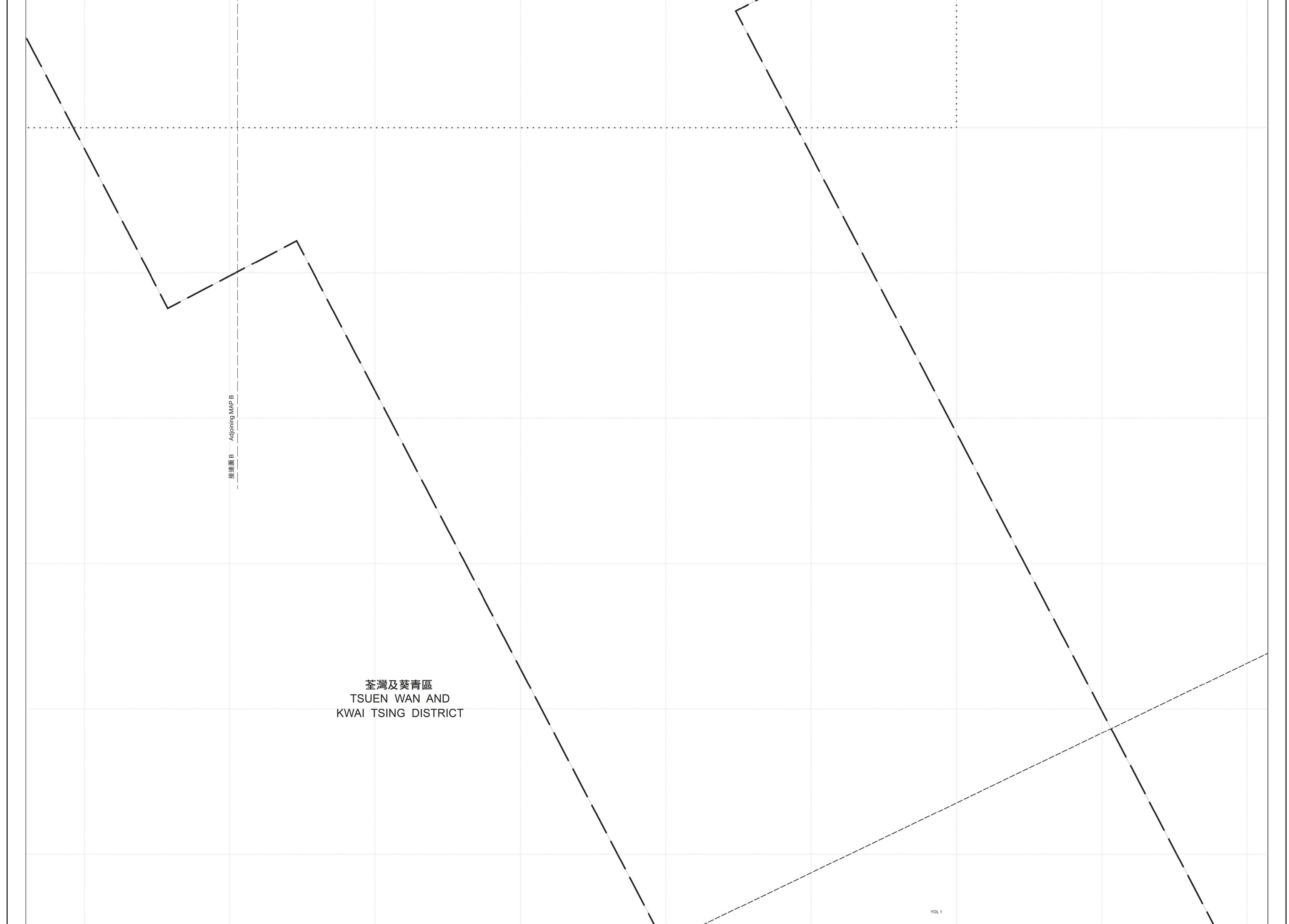
圖 A MAP A



		<u>MAP C</u>	
	比例尺 SCALE 1:1 000 * metres 20 0 20 40 60 80 100 metres	• ss FOR IDENTIFICAT	ATION PURPOSES ONLY
	收 地 圖 則	檔案編號 L/M 1 in DLO/TWKT/TW 1/WF File Nos.	NRN/2023 & DSO/TWKT13/23/37
	道路(工程、使用及補償)條例(第370章) 工務計劃項目第 6884TH 號	測量圖編號 Survey Sheet Nos. 6-SW-25B/D & 6-SE-21A/C	C
全湾癸青地以專貝 District Lands Officer, Tsuen Wan and Kwai Tsing 日期 Date07/09/2023	十 一 號 幹 線 (元 朗 至 北 大 嶼 山 段) RESUMPTION PLAN	發展藍圖編號 Layout Plan No.	
地政總署 荃灣葵青地政處 District Lands Office, Tsuen Wan and Kwai Tsing Lands Department	ROADS (WORKS, USE AND COMPENSATION) ORDINANCE (CHAP PWP ITEM NO. 6884TH	PTER 370) 参考圖編號 Reference Plan Nos. 284104/GZ/1020 to 1025	(路政署) (HyD)
Lands Department 圖則由荃灣葵青測量處繪製 Plan Prepared by District Survey Office, Tsuen Wan and Kwai Tsing ©香港特別行政區政府一版權所有 Copyright reserved - Hong Kong SAR Government	ROUTE 11 (SECTION BETWEEN YUEN LONG AND NORTH LA	ANTAU) 圖則編號 TWM4405 PLAN No. TWM4405	(第一張 共三張) (Sheet 1 of 3)



Fiet Rock	SEA SEA		A and MAP C
	比例尺 SC metres 20 0 20	CALE 1:1 000 40 60 80 100 metres	只作識別用 FOR IDENTIFICATION PURPOSES ONLY
	收地	也圖則	檔案編號 File Nos. L/M 1 in DLO/TWKT/TW 1/WRN/2023 & DSO/TWKT13/23/37
		補償)條例(第370章) 第 6884TH 號	測量圖編號 Survey Sheet Nos. 6-SW-25A/B/C/D
全湾癸肓地以專貝 District Lands Officer, Tsuen Wan and Kwai Tsing 日期 Date07/09/2023		; 朗至北大嶼山段) TION PLAN	發展藍圖編號 Layout Plan No.
地政總署 荃灣葵青地政處 District Lands Office, Tsuen Wan and Kwai Tsing Lands Department	ROADS (WORKS, USE AND COMPEN	ROADS (WORKS, USE AND COMPENSATION) ORDINANCE (CHAPTER 370) PWP ITEM NO. 6884TH ROUTE 11 (SECTION BETWEEN YUEN LONG AND NORTH LANTAU)	
LANGS DEPARTMENT 圖則由荃灣葵青測量處繪製 Plan Prepared by District Survey Office, Tsuen Wan and Kwai Tsing © 香港特別行政區政府一版權所有 Copyright reserved - Hong Kong SAR Government			



	離島區 ISLANDS DISTRICT	
	比例尺 SCALE 1:1 000 ^{**} metres 20 0 20 40 60 80 100 metres 	只作識別用 FOR IDENTIFICATION PURPOSES ONLY 檔案編號 File Neg
	收地圖則 道路(工程、使用及補償)條例(第370章) 工務計劃項目第 6884TH 號 十一號幹線(元朗至北大嶼山段)	File Nos. E/M T III DEO/TWK1/TW 1/WRN/2023 & DSO/TWK1/3/23/3/ 測量圖編號 Survey Sheet Nos. 6-SW-25D, 10-NW-5B & 10-NE-1A 發展藍圖編號 Layout Plan No.
地政總署 荃灣葵青地政處 District Lands Office, Tsuen Wan and Kwai Tsing Lands Department 圖則由荃灣葵青測量處繪製 Plan Prepared by District Survey Office, Tsuen Wan and Kwai Tsing © 香港特別行政區政府一版權所有 Copyright reserved - Hong Kong SAR Government	ROADS (WORKS, USE AND COMPENSATION) ORDINANCE (CHAPTER 370) PWP ITEM NO. 6884TH ROUTE 11 (SECTION BETWEEN YUEN LONG AND NORTH LANTAU)	参考圖編號 Reference Plan Nos. 284104/GZ/1020 to 1025 (B政署) (HyD) 圖則編號 PLAN No. TWM4405 (第三張 共三張) (Sheet 3 of 3)